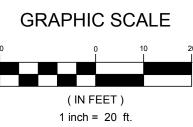


ZONING CLASS	IFICATION - RESIDEN	NTIAL R-2	
	PARCEL NUMBER	2500200020	2500200020
	REQUIRED/ALLOW	EXISTING	PROPOSED
LOT WIDTH	50 FEET	75 FEET	75 FEET
LOT AREA	7,000 SF	15,000 SF	15,000 SF
BUILDING COVERAGE	MAX. 40% TOTAL LOT AREA	-	56%
BLDG. SET BACK	NONE	-	-
SIDE YARD	MIN. 10 FEET (25 FEET AGGREGATE WIDTH)	25 FEET	25 FEET
FRONT YARD	25 FEET	25 FEET	25 FEET
REAR YARD	10 FEET	10 FEET	10 FEET
BLDG. HEIGHT	35 FEET	35 FEET	< 35 FEET

OWNER
TOWN OF TOWNSEND
141 MAIN STREET
TOWNSEND, DE. 19734
PROPERTY INFORMATION
LOT AREA: 15,000 S.F.
IMPERVIOUS AREA: 8,422 S.F.



REMINGTON & VERNICK

UNIVERSITY OFFICE PLAZA
BELLEVUE BUILDING
262 CHAPMAN ROAD, SUITE 105
NEWARK, DE 19702
(302) 266-0212, FAX (302) 266-6208
WEB ADDRESS: RVE.COM
Excellence • Innovation • Service

ENGINEERS

DATE:

CHRISTOPHER J FAZIO PROFESSIONAL ENGINEER LIC. No. 12175

ALL DOCUMENTS PREPARED BY REMINGTON & VERNICK ENGINEERS AND AFFILIATES ARE INSTRUMENTS OF SERVICE IN RESPECT OF THE PROJECT. THEY ARE NOT INTENDED OR REPRESENTED TO BE SUITABLE FOR REUSE BY OWNER OR OTHERS ON EXTENSIONS OF THE PROJECT OR ON ANY OTHER PROJECT. ANY REUSE WITHOUT WRITTEN VERIFICATION OR ADAPTATION BY REMINGTON & VERNICK ENGINEERS AND AFFILIATES FOR THE SPECIFIC PURPOSE INTENDED WILL BE AT OWNERS SOLE RISK AND WITHOUT LIABILITY OR LEGAL EXPOSURE TO REMINGTON & VERNICK ENGINEERS AND AFFILIATES; AND OWNER SHALL INDEMNIFY AND HOLD HARMLESS REMINGTON & VERNICK ENGINEERS AND AFFILIATES FROM ALL CLAIMS, DAMAGES, LOSSES AND EXPENSES ARISING OUT OF OR R E S U L T I N G T H E R E F R O M .

BY CHK	_	DATE	REVISION	S.
1	'	1	1	- 1

OWNSEND


TOWN OF TOWNSEND
201 MAIN STREET





ZONING CLASS	IFICATION - RESIDE	NTIAL R-2	
	PARCEL NUMBER	2500200020	2500200020
	REQUIRED/ALLOW	EXISTING	PROPOSED
LOT WIDTH	50 FEET	75 FEET	75 FEET
LOT AREA	7,000 SF	15,000 SF	15,000 SF
BUILDING COVERAGE	MAX. 40% TOTAL LOT AREA	-	56%
BLDG. SET BACK	NONE	-	-
SIDE YARD	MIN. 10 FEET (25 FEET AGGREGATE WIDTH)	25 FEET	25 FEET
FRONT YARD	25 FEET	25 FEET	25 FEET
REAR YARD	10 FEET	10 FEET	10 FEET
BLDG. HEIGHT	35 FEET	35 FEET	< 35 FEET

OWNER
TOWN OF TOWNSEND
141 MAIN STREET
TOWNSEND, DE. 19734
PROPERTY INFORMATION
LOT AREA: 15,000 S.F.
IMPERVIOUS AREA: 8,422 S.F.



REMINGTON & VERNICK ENGINEERS

NEWARK, DE 19702
(302) 266-0212, FAX (302) 266-6208
WEB ADDRESS: RVE.COM

Excellence • Innovation • Service

UNIVERSITY OFFICE PLAZA BELLEVUE BUILDING 262 CHAPMAN ROAD, SUITE 105

CHRISTOPHER J FAZIO

PROFESSIONAL ENGINEER LIC. No. 12175

ALL DOCUMENTS PREPARED BY REMINGTON & VERNICK ENGINEERS AND AFFILIATES ARE INSTRUMENTS OF SERVICE IN RESPECT OF THE PROJECT. THEY ARE NOT INTENDED OR REPRESENTED TO BE SUITABLE FOR REUSE BY OWNER OR OTHERS ON EXTENSIONS OF THE PROJECT OR ON ANY OTHER PROJECT. ANY REUSE WITHOUT WRITTEN VERIFICATION OR ADAPTATION BY REMINGTON & VERNICK ENGINEERS AND AFFILIATES FOR THE SPECIFIC PURPOSE INTENDED WILL BE AT OWNERS SOLE RISK AND WITHOUT LIABILITY OR LEGAL EXPOSURE TO REMINGTON & VERNICK ENGINEERS AND AFFILIATES; AND OWNER SHALL INDEMNIFY AND HOLD HARMLESS REMINGTON & VERNICK ENGINEERS AND AFFILIATES FROM ALL CLAIMS, DAMAGES, LOSSES AND EXPENSES ARISING OUT OF OR R E S U L T I N G T H E R E F R O M .

	1		ı	1	1
$\overline{\bigcap}$	No.	REVISION	DATE	BY CHI	흥

					'	
フーレンコー		DF TOWNSEND	AIN STREET			

 DRAWN BY:
 DESIGN BY:
 CHECKED BY:
 SCALE:

 JMB
 EVO
 CJF
 AS NOTED

 DATE:
 SHEET No.:

 8-2023
 2
 Of 4


 DNTET107
 DNTET107



ZONING CLASSIFICATION - RESIDENTIAL | R-2

PARCEL NUMBER 2500200020 2500200020 REQUIRED/ALLOW **EXISTING** PROPOSED LOT WIDTH 50 FEET 75 FEET 75 FEET LOT AREA 7,000 SF 15,000 SF 15,000 SF BUILDING COVERAGE MAX. 40% TOTAL LOT AREA 45% BLDG. SET BACK NONE MIN. 10 FEET (25 FEET AGGREGATE WIDTH) SIDE YARD 25 FEET 25 FEET FRONT YARD 25 FEET 25 FEET 25 FEET **REAR YARD** 10 FEET 10 FEET 10 FEET 35 FEET 35 FEET BLDG. HEIGHT < 35 FEET

OWNER
TOWN OF TOWNSEND
141 MAIN STREET
TOWNSEND, DE. 19734
PROPERTY INFORMATION
LOT AREA: 15,000 S.F.
IMPERVIOUS AREA: 6,786 S.F.



RVE
1901
REMINGTON
& VERNICK

UNIVERSITY OFFICE PLAZA
BELLEVUE BUILDING
262 CHAPMAN ROAD, SUITE 105
NEWARK, DE 19702
(302) 266-0212, FAX (302) 266-6208
WEB ADDRESS: RVE.COM

Excellence • Innovation • Service

ENGINEERS

DATE:

CHRISTOPHER J FAZIO PROFESSIONAL ENGINEER LIC. No. 12175

ALL DOCUMENTS PREPARED BY REMINGTON & VERNICK ENGINEERS AND AFFILIATES ARE INSTRUMENTS OF SERVICE IN RESPECT OF THE PROJECT. THEY ARE NOT INTENDED OR REPRESENTED TO BE SUITABLE FOR REUSE BY OWNER OR OTHERS ON EXTENSIONS OF THE PROJECT OR ON ANY OTHER PROJECT. ANY REUSE WITHOUT WRITTEN VERIFICATION OR ADAPTATION BY REMINGTON & VERNICK ENGINEERS AND AFFILIATES FOR THE SPECIFIC PURPOSE INTENDED WILL BE AT OWNERS SOLE RISK AND WITHOUT LIABILITY OR LEGAL EXPOSURE TO REMINGTON & VERNICK ENGINEERS AND AFFILIATES; AND OWNER SHALL INDEMNIFY AND HOLD HARMLESS REMINGTON & VERNICK ENGINEERS AND AFFILIATES FROM ALL CLAIMS, DAMAGES, LOSSES AND EXPENSES ARISING OUT OF OR R E S U L T I N G T H E R E F R O M .

BY CHK	ВУ	DATE	REVISION	Š.
1	ı	1	1	- 1

TOWNSEND STREET

TOWN OF TOWNSEND
201 MAIN STREET

QNASNWOT TO NWOT


DRAWN BY: DESIGN BY: CHECKED BY: SCALE:

JMB EVO CJF AS NOTED

DATE: SHEET No.:

8-2023

JOB No.:
DNTET107



REMINGTON & VERNICK

UNIVERSITY OFFICE PLAZA BELLEVUE BUILDING 262 CHAPMAN ROAD, SUITE 105 NEWARK, DE 19702 (302) 266-0212, FAX (302) 266-6208 WEB ADDRESS : RVE.COM Excellence • Innovation • Service

ENGINEERS

CHRISTOPHER J FAZIO PROFESSIONAL ENGINEER LIC. No. 12175

ALL DOCUMENTS PREPARED BY REMINGTON & VERNICK ENGINEERS AND AFFILIATES ARE INSTRUMENTS OF SERVICE IN RESPECT OF THE PROJECT. THEY ARE NOT INTENDED OR REPRESENTED TO BE SUITABLE FOR REUSE BY OWNER OR OTHERS ON EXTENSIONS OF THE PROJECT OR ON ANY OTHER PROJECT. ANY REUSE WITHOUT WRITTEN VERIFICATION OR ADAPTATION BY REMINGTON & VERNICK ENGINEERS AND AFFILIATES FOR THE SPECIFIC PURPOSE INTENDED WILL BE AT OWNERS SOLE RISK AND WITHOUT LIABILITY OR LEGAL EXPOSURE TO REMINGTON & VERNICK ENGINEERS AND AFFILIATES; AND OWNER SHALL INDEMNIFY AND HOLD HARMLESS REMINGTON & VERNICK ENGINEERS AND AFFILIATES FROM ALL CLAIMS, DAMAGES, LOSSES AND EXPENSES ARISING OUT OF OR R E S U L T I N G T H E R E F R O M .

				ı
- 1	-	ı	ı	
O	REVISION	DATE	BY CH	ᇰ

JMB EVO

DATE:

8-2023

JOB No.:

CJF AS NOTED

SHEET No.:

4 of 4

50 FEET 75 FEET 75 FEET 7,000 SF 15,000 SF 15,000 SF BUILDING COVERAGE MAX. 40% TOTAL LOT AREA 45% BLDG. SET BACK NONE MIN. 10 FEET (25 FEET AGGREGATE WIDTH) 25 FEET 25 FEET 25 FEET 25 FEET 25 FEET

2500200020

EXISTING

10 FEET

35 FEET

2500200020

PROPOSED

10 FEET

< 35 FEET

ZONING CLASSIFICATION - RESIDENTIAL | R-2

PARCEL NUMBER

REQUIRED/ALLOW

10 FEET

35 FEET

LOT WIDTH

LOT AREA

SIDE YARD

FRONT YARD

REAR YARD

BLDG. HEIGHT

OWNER
TOWN OF TOWNSEND
141 MAIN STREET
TOWNSEND, DE. 19734 PROPERTY INFORMATION

LOT AREA: 15,000 S.F.

IMPERVIOUS AREA: 6,786 S.F.

